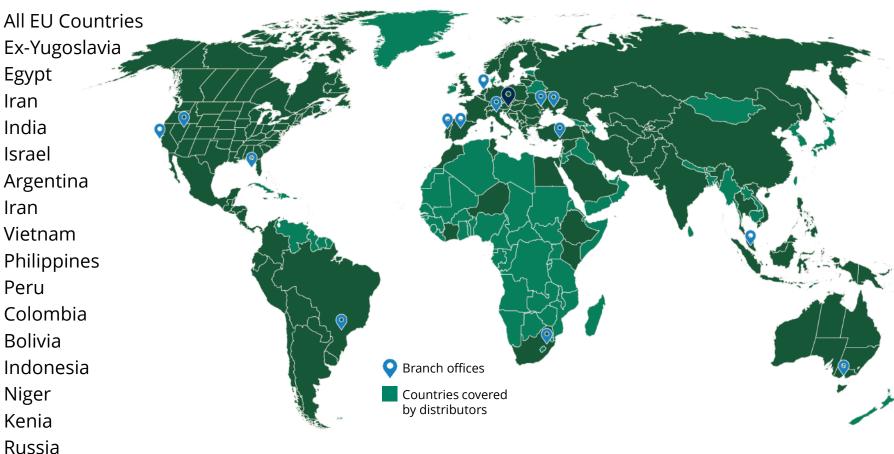


## 35 years - Pessl Instruments: Experienced, Global, Successful!

REPRESENTATIONS DEALERS & AFTER-SALES SERVICE POINTS:

**HEADQUARTERS:** 

Weiz, Austria



AFFILIATES & DISTRIBUTORS

**METOS**<sup>®</sup>ANZ

**METOS**® BRASIL

**METOS**° FRANCE

**METOS**® IBERIA

METOS<sup>®</sup>ITALY

METOS® LATAM

**METOS**® MOLDOVA

**METOS**®MX

**METOS®** POLSKA

METOS<sup>®</sup> SOUTH AFRICA

METOS<sup>®</sup> SOUTH-EAST ASIA

**METOS**®TURKEY

**METOS** UKRAINE

METOS<sup>®</sup>USA

AQUAGR<sup>1</sup> (Portugal)

AGRIPRECISION (Morocco)

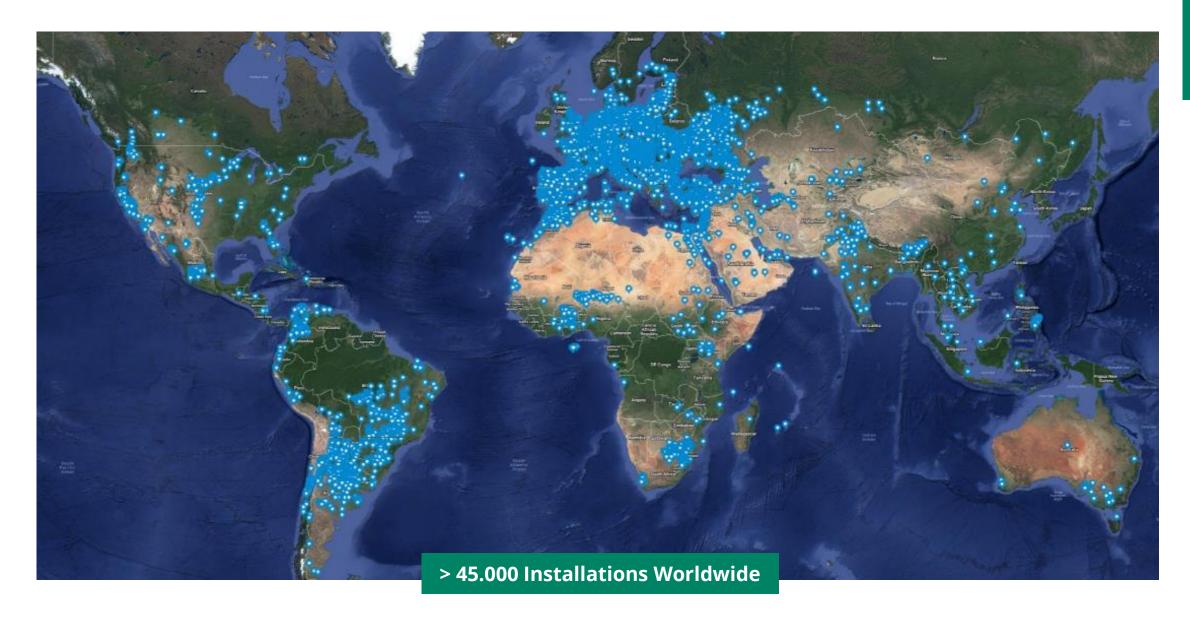
> 45.000 stations up & running

> 250.000 sensors connected

> **85 countries** installed

> 180 people employed

#### **Worldwide Installations**



#### **Pessl Instruments Over Time**





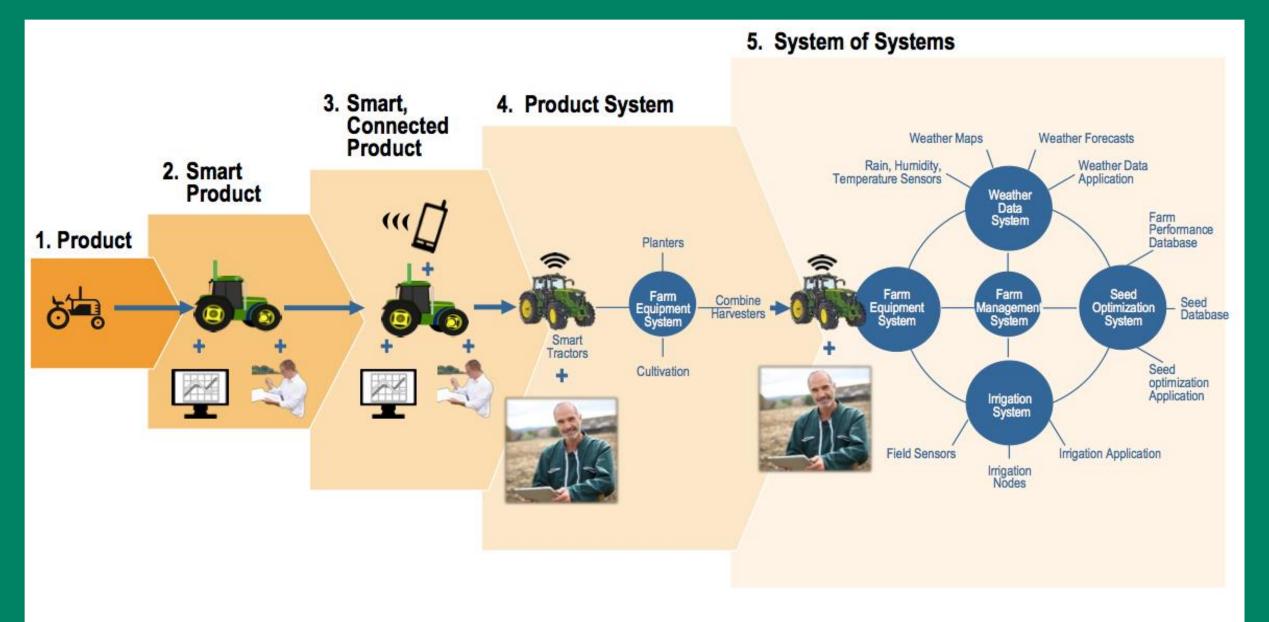








#### From the Product to Interconnection with IOT



#### Value proposition: real insights for farmers

Proper Time of planting





Optimal Water Balance **Planning** 

Timely Fertilizer Application



**Sustainable Agriculture** 



- ✓ High Yield
- ✓ Premium Quality
- ✓ Food Safety
- ✓ Environment Friendly



Perfect Storage Monitoring





**Optimal Crop** Management

## What is required? Connectivity in the fields!





#### IoT APPLICATION ENABLEMENT



Big Data Storage

laaS

**BUILD** 

PaaS

**DEPLOY** 

FieldClimate Platform

SaaS

BUY

iMETEO weather forecast, disease models, picture recognition etc.



#### CONNECTIVITY

#### **WIRED**

(interface needed: WiFi, LoRa, Bluetooth, ...)

Optical Wire Copper Ethernet

Cable

**WIRELESS Long Range** 

(Licensed/Public)

GSM, 2G, 3G LTE

Satellite

LTE Cat O/Cat 1 5G







WIRELESS Short Range

(Unlicensed/Public)

Bluetooth Radio



#### **WIRELESS LPWAN**

LoRa (Unlicensed Private/ Hvbrid/Public)

SigFox (Unlicensed Private) NB IoT (Licinsed/Public)



#### MONITORING & LOGGING



3.3























WAN

ECO D3

iMETOS®

LoRa

NB IoT

PRO

CropVIEW®

iSCOUT®

Object Tracker Active Tracker

Topsoil Mapper

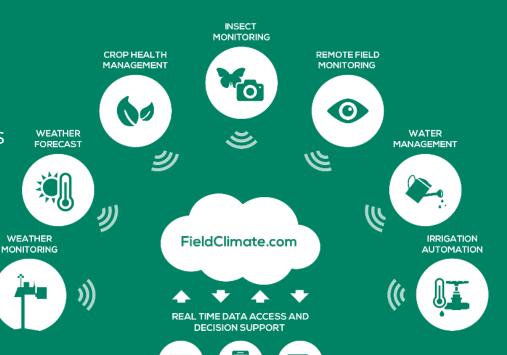
## **Holistic Solutions for Smart Agriculture**

## **Pessl Instruments Decision Support Software Solutions**

- In field Monitoring (Weather)
- Site Specific Weather Forecasts
- Disease Forecast Modelling
- Crop Monitor
- Insect Monitor
- Soil Moisture Monitor
- Soil Analyses
- Fertility Monitor
- Storage / Tank Monitoring
- GPS Work Tracking on machines

#### **Active Alert/Automation**

- Accident Warning System
- Theft
- Frost warning systems
- Automation in Irrigation



#### FieldClimate Mobile App







MONITORING



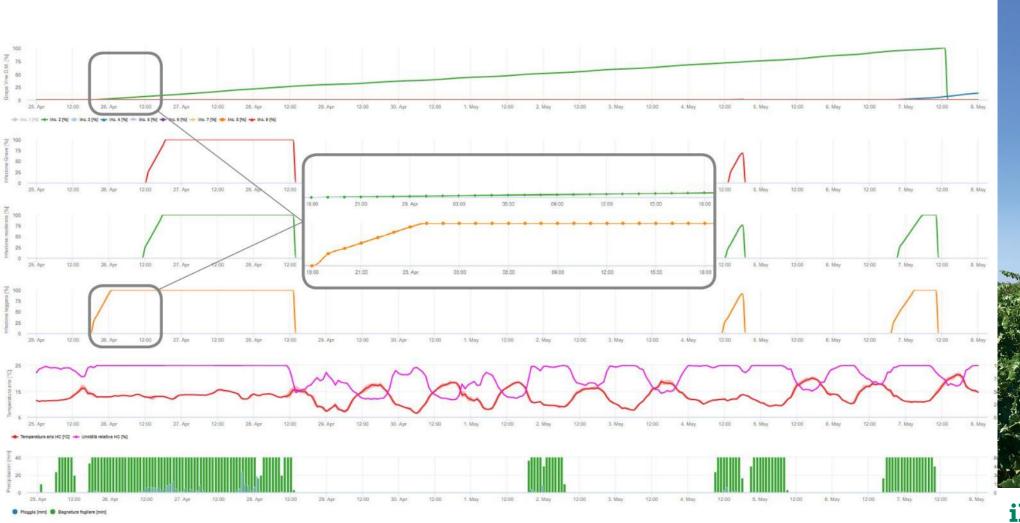
# iMETOS® Weather data Soil Moisture

iMETOS® 3.3 is a durable and flexible data logger for all climatic conditions, powered by rechargeable batteries and a solar panel. The data logger has a built-in UMTS/ CDMA modem for direct communication with the FieldClimate platform, and can handle up to 600 sensors through the intelligent sensor bus system. The system is extremely reliable due to a non-volatile internal memory and can store more than 8 MB of logged data (cca. 2 years).





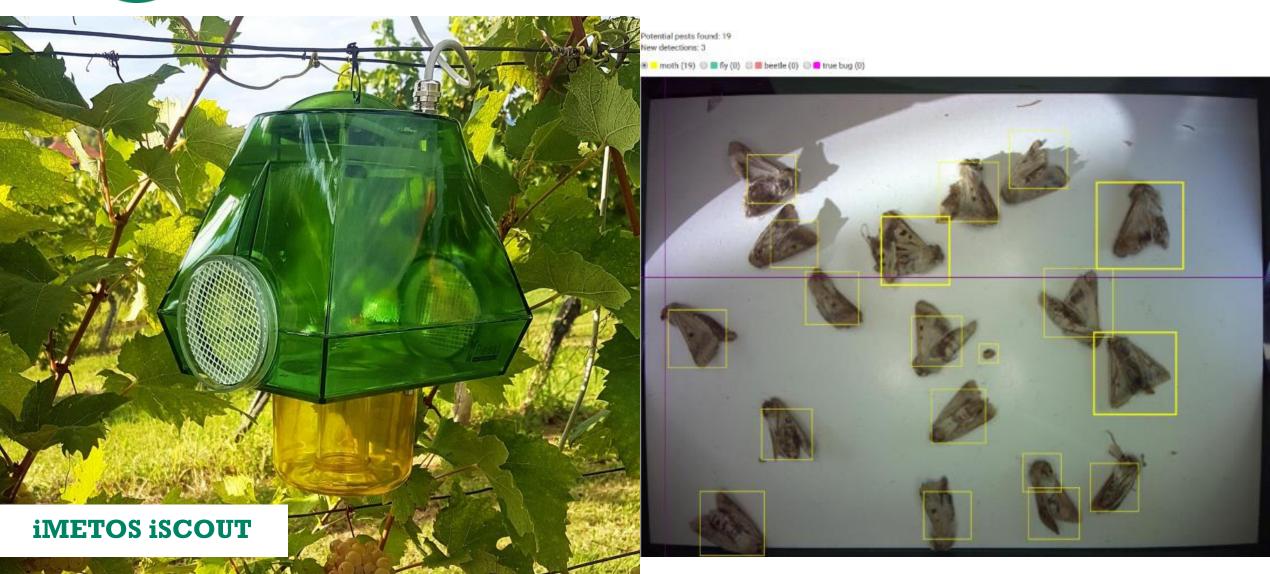
## **Decision Support Systems (DSS)**







## **Automatic Insect Monitoring**





## Crop Growth and Yield with AI





## Early Warning on Risk Management





## Soil Analytics – Everywhere and Any Time



iMETOS MobiLAB

#### **Mobile Soil Lab**

#### All Items included to run Soil Lab:

- Portable Case
- iMETOS MobiLab Device
- Power and USB Cables
- USB HUB with Shaker and Scale
- Microfluidic Chip
- Run Buffer
- Syringe with Needle

• PC Software




iMETOS MobiLAB





Electromagnetic Soil Monitoring Non invasive Topsoil Mapping

#### **TOPSOIL MAPPER**

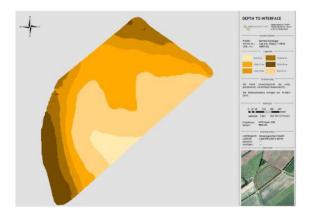


#### CONDUCTIVITY

**COMPACTION** 

**TEXTURE** 

**REL. WATER CONTENT** 









#### **Asset Tracking and Preventative Maintenance**





#### **Irrigation Management and Automation**





